Cretaceous possibilities: Sedimentology and reservoir potential of the Early Cretaceous Isachsen Formation of the Sverdrup Basin, Ellef Ringnes Island, Arctic Canada

Dylan Tullius

Department of Geoscience University of Calgary, Calgary, AB, Canada

dntulliu@ucalgary.ca

Jennifer Galloway

Geological Survey of Canada, Calgary, AB, Canada

Jennifer.Galloway@NRCan.gc.ca

Hamed Sanei

Geological Survey of Canada, Calgary, AB, Canada

Hamed.Sanei@NRCan.gc.ca

Andrew Leier

Department of Geoscience University of Calgary, Calgary, AB, Canada

aleier@ucalgary.ca

Per Kent Pedersen

Department of Geoscience University of Calgary, Calgary, AB, Canada pkpeders@ucalgary.ca

GeoConvention 2012: Vision

The Isachsen Formation is a Valanginian to Aptian-aged fluvio-deltaic succession ranging in thickness from tens of meters to over 1400 m within the Sverdrup Basin of the Canadian Arctic Archipelago (Figures 1, 2). The formation exhibits a variety of lithologies including coarse-grained quartz-arenite sandstones, fine-grained ripple laminated sandstones and siltstones, marine mudstones and coals that were deposited in marginal marine, marine shelf, meandering and braided river, depositional environments.

A sedimentological study of the Isachsen Formation on Ellef Ringnes Island based on seven measured stratigraphic sections demonstrates that the formation contains source and reservoir potential. Porous, coarse-grained sandstone and pebble conglomerate successions up to 35 m thick are potential primary reservoirs. These coarse-grained successions display lateral continuity over the study area and occur at two separate intervals in most of the sections measured. These strata are overlain by thick deposits of mudstones that may provide a seal to hydrocarbon migration.

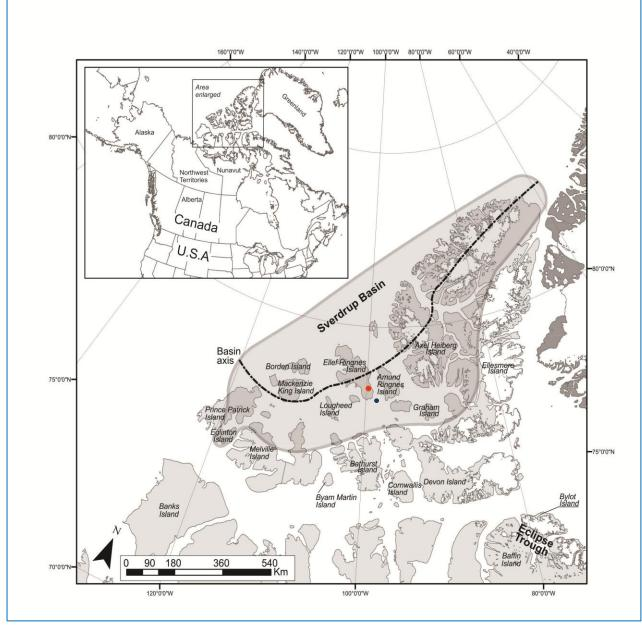


Figure 1: Map of the Canadian Arctic Archipelago showing the outline of Sverdrup Basin, basin axis, and the location of Ellef Ringnes Island. Location of the Hoodoo Dome H-37 oil and gas well shown with a red dot, Balaena D-58 oil and gas well shown with a blue dot. (modified from, Galloway et al. In prep)

Nearly all hydrocarbon deposits discovered to date with in the Canadian Arctic Archipelago occur within Mesozoic strata. Main targets within the Sverdrup Basin have been Triassic and Jurassic units within salt cored anticlinal traps, specifically the Heiberg Group that includes the Late Triassic-Early Jurassic Heiberg Formation, and its lateral equivalents, the King Christian and Skybattle formations. Heiberg Group targets have yielded significant gas field discoveries including the Drake and Hecla fields on Sabine Peninsula, however little oil has been discovered within these units.

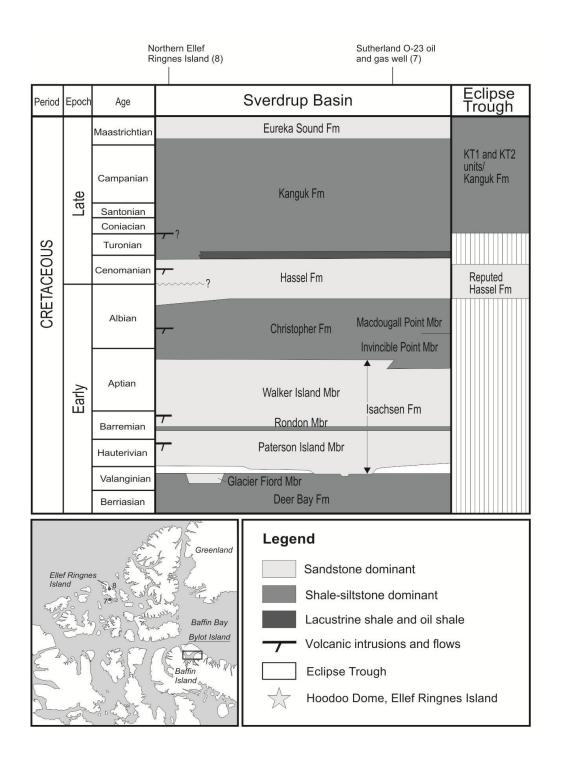


Figure 2: Middle to Upper Mesozoic stratigraphy of Ellef Ringnes Island (compiled from Embry 1991; Dewing and Embry 2007; Obermajer et al. 2007 *in* Galloway et al. In prep)

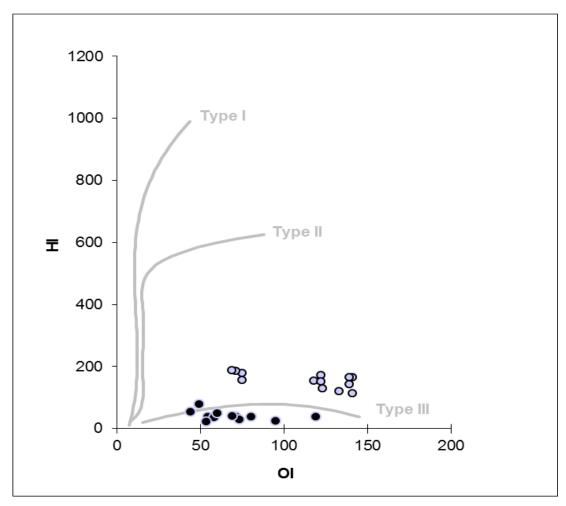
The largest oil field discovered within the Sverdrup Basin is pooled within the Late Jurassic Awingak Formation that holds roughly .66 billion bbl, more than the combined oil reserves of Heiberg Group reservoirs. The second largest oil field discovered in the Sverdrup Basin is estimated to hold roughly .59 billion bbl within the Isachsen Formation in the offshore Balaena D-58 oil and gas well just

southwest of Ellef Ringnes Island. Surface stratigraphic studies on Ellef Ringnes Island confirm reservoir pay zones of comparable magnitude to the 30m >30% porosity pay zone of Isachsen Formation preserved in the Balaena D-58 well.

The Awingak Formation unconformably underlies the Isachsen Formation at many locations near the southern, western and eastern margins of the Sverdrup Basin. It is reasonable to assume that fractures and faults influencing oil migration into Awingak reservoirs in these locations may also influence accumulation within Isachsen Formation targets. On Ellef Ringnes Island the Awingak Formation, where present, is separated from the Isachsen Formation by highly fractured mudstones of the Jurassic Deer Bay Formation. Basinward, Awingak Formation sandstones are replaced with mudstones and siltstones of the Ringnes Formation that may also contain intervals with oil generative potential [Stewart et al., 1992]. The fractured mudstones of the overlying Deer Bay Formation may permit hydraulic conductivity between Awingak and Ringnes formations as well as Isachsen reservoirs

Although both oil and gas accumulations have been found within the Isachsen Formation in the Sverdrup Basin, the formation has rarely been viewed as a target for resource extraction due to its shallow burial and generally insufficient thermal maturity. Prevalent halokinetic activity associated with salt diapirs, sourced from Carboniferous evaporites in the western portions of the basin, allow for the possibility of significant fracturing and oil migration from deeper source rocks to shallower reservoir units such as the Isachsen Formation. Salt accumulation in the form of wings and canopies has been interpreted on Ellef Ringnes and Axel Heiberg Island to have been initiated beneath some of the more competent beds within the Isachsen Formation, creating trap potential within this unit [Boutelier et al., 2010; Jackson and Harrison, 2006]. It is also possible that marginally mature source rocks, such as the underlying Jameson Bay Formation that contains oil prone Type II kerogen may increase in maturity locally around salt intrusions due to hot fluid circulation and high geothermal gradients (Issler, 1985; Gentzis and Goodarzi, 1998), thus increasing the likelihood for hydrocarbon generation at these locations.

Vitrinite reflectance studies from the Hoodoo H-37 well on southern Ellef Ringnes Island indicate mature kerogen within the Patterson Island Member of the Isachsen Formation (Figure 3). This suggests either thermal alteration of indigenous kerogen occurred due to hot fluid circulation and elevated geothermal gradients associated with salt diapirism or represents reworked mature material recycling into the Isachsen Formation. The most promising reservoir potential present within the study on Ellef Ringnes Island lies within coarse-grained and conglomeratic braided stream deposits in the lower Isachsen Formation assigned to the Patterson Island Member. This facies was present at every location viewed within the study area and in several locations measured over 40m thick. The extent of these braided stream deposits is documented by identical facies described in early studies on Amund Ringnes, King Christian, Cornwall, Lougheed and lesser Islands within the same lower stratigraphic horizon [Balkwill, HR., 1983; Balkwill and Roy, 197; Balkwill et al., 1983; Roy, 1973;]. These deposits are even documented beyond the limits of the Sverdrup Basin within the Isachsen Formation on Banks Island [Miall, 1979], further confirming the validity of this facies as a laterally extensive reservoir prospect. The economic viability of resource extraction form this region of the globe requires large oil plays for successful projects. With this in mind, Early Cretaceous reservoirs should not be overlooked in future exploration efforts.



- Walker Island Member
- Patterson Island Member

Figure 3: Pseudo Van Krevelen diagram of organic matter preserved in Isachsen Formation cuttings samples from the Hoodoo Dome H-37 oil and gas well. Patterson Island Member samples contain hydrogen-enriched oil prone Type II kerogen (Modified from Galloway et al. In prep).

References

- Balkwill, H.R., 1983. Geology of Amund Ringnes, Cornwall and Haig-Thomas Islands, District of Franklin; *Geological Survey of Canada, Memoir* 390.
- Balkwill, H.R., and Roy, K.J., 1977. Geology, King Christian Island, District of Franklin; Geologic Survey of Canada, Memoir 386.
- Balkwill, H.R., Hopkins, W.S. Jr., and Wall, J.H., 1982. Geology, Lougheed Island, District of Franklin; Geological Survey of Canada, Memoir 395.
- Boutelier, J., Cruden, A., Brent, T., and Stephenson, R., 2010, Timing and mechanisms controlling evaporite diapirism on Ellef Ringnes Island, Canadian Arctic Archepelago, *in Basin Research*, 2010.
- Dewing, K., Embry, A.F., 2007. Geological and geochemical data from the Canadian Arctic Islands. Part I stratigraphic tops from Arctic Islands' oil and gas exploration boreholes. Geological Survey of Canada Open File 5442.
- Embry, A.F., 1991. Mesozoic history of the Arctic Islands, Chapter 14, in: Trettin, H.P. (Ed.), Inuitian Orogen and Arctic Platform: Canada and Greenland. Geological Survey of Canada, Geology of Canada, 3: 369-433.
- Issler, D. 1985. Calculation of organic maturation levels for offshore eastern Canada implications for general application of Lopatin's method. Canadian Journal of Earth Sciences 21: 477-487.
- Galloway, J.M., Sweet, A.R., Sanei, H., Dewing, K., Swindles, G.T., Hadlari, T., Embry, A.F., Reyes, J. In prep. Source rock characterization and biostratigraphy (palynology) of Late Jurassic to Early Cretaceous strata preserved in the Hoodoo Dome H-37 oil and gas well, Ellef Ringnes Isalnd, Sverdrup Basin, Canada.
- Gentzis, T., Goodarzi, F. 1998. Thermal maturation in the Ellef Ringnes Island and surrounding area, Sverdrup Basin. Energy Sources 20: 913-934.
- Jackson, M.P.A., and Harrison, J.C., 2006, An allochthonous salt canopy on Axel Heiberg Island, Sverdrup Basin, Arctic Canada: *Geological Society of America Bulletin, 34*; no. 12; 1045-1048
- Miall, A.D., 1979. Mesozoic and Tertiary Geology of Banks Island, Arctic Canada; *Geological Survey of Canada*, Memoir 387.
- Obermajer, M., Stewart, K.R., Dewing, K., 2007. Geological and geochemical data from the Canadian Arctic Islands. Part II: Rock-Eval data. Geological Survey of Canada, Open File 54590, 1CD.
- Roy, K.J., 1973. Isachsen Formation, Amund Ringnes Island, District of Franklin; in Report of Activities, Part A, Geological Survey of Canada, Paper 73-1, pt. A: 269-273
- Stewart, K.R., Embry, A.F., Goodarzi, G., Skibo, D.N. 1992. Evaluation of organic maturity and hydrocarbon source potential of the Ringnes Formation, Sverdrup Basin, Arctic Canada. Organic Geochmistry 18: 317-332.